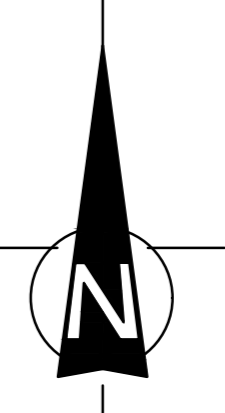



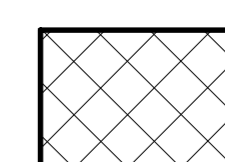
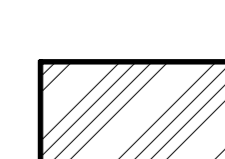
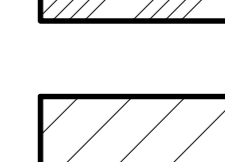
SCHEMATIC PLATFORM CROSS SECTION BUILDING AREA

PERIMETER OF EXISTING BUILDING



SURFACE BED & TOP OF ROAD LAYERWORKS TO BE DEMOLISHED

LEGEND

-  EXISTING BUILDING TO REMAIN
-  EXISTING BUILDING TO BE DEMOLISHED PART OF CIVIL CONTRACT
-  NEW BUILDING PLATFORM
-  EXISTING BUILDING TO BE DEMOLISHED NOT PART OF CIVIL CONTRACT

REV	DATE	DESCRIPTION
A	2019-10-04	ISSUED FOR TENDER

REVISIONS	
CLIENT	PUBLIC INVESTMENT CORPORATION* (Pty) Ltd



According to the Copyright Act (Act No 98 of 1978) No part of this document may be reproduced, stored in a retrieval system or transmitted in any form or by any means whatsoever including Mechanical, Electronic, Photocopying, Microfilming or any other system of information storage without the written permission of NYELETI CONSULTING (Pty) Ltd

DESIGNED BY	G Mntsear
NAME	G Mntsear
Reg. No.	970287

CHECKED BY	G Mntsear
NAME	G Mntsear
Prof. Reg. No.	970287

DRAWN BY	I Pretorius
NAME	I Pretorius

PROJECT	GA-RANKUWA CITY
DRAWING DESCRIPTION	BULK EARTHWORKS PLAN LAYOUT : BUILDING

SCALE: AS SHOWN	DRAWING NUMBER	REVISION
	20793 - 010	B

NOTE: FOR NOTES REFER TO DWG 20793-000